

# THE STROBRIDGE/NORBRIDGE INTERSECTION IMPROVEMENT PROJECT

UNINCORPORATED ALAMEDA COUNTY
BICYCLE & PEDESTRIAN ADVISORY COMMITTEE

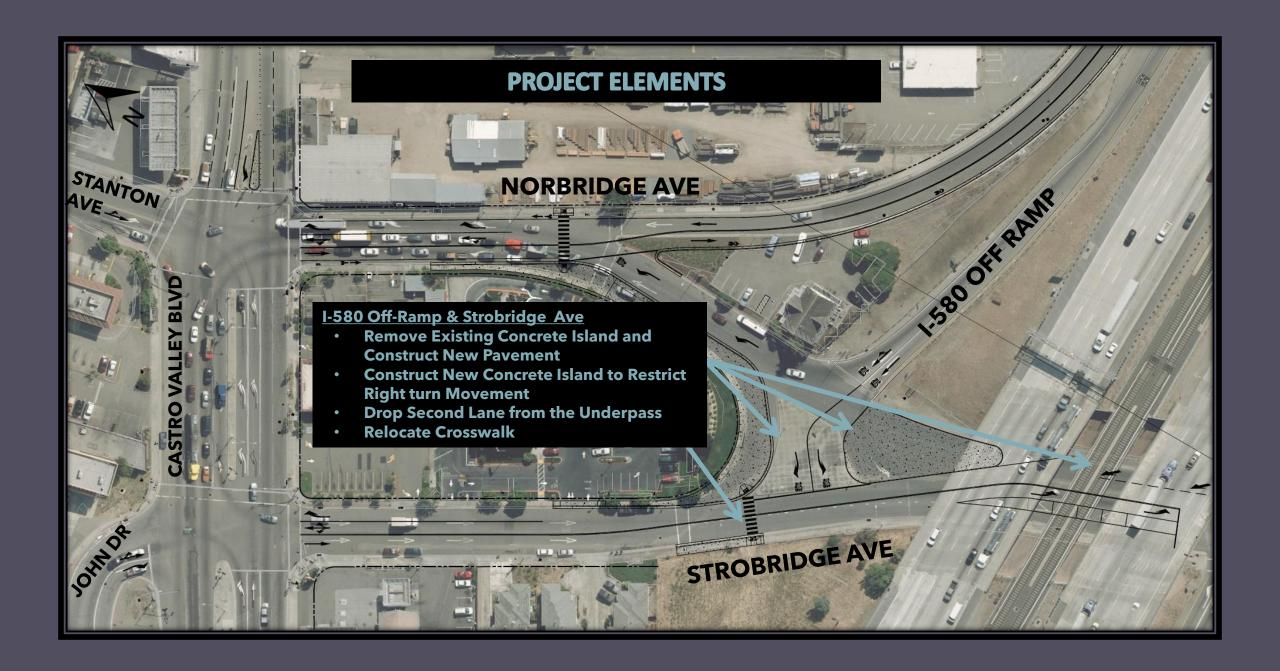
MARCH 23, 2023

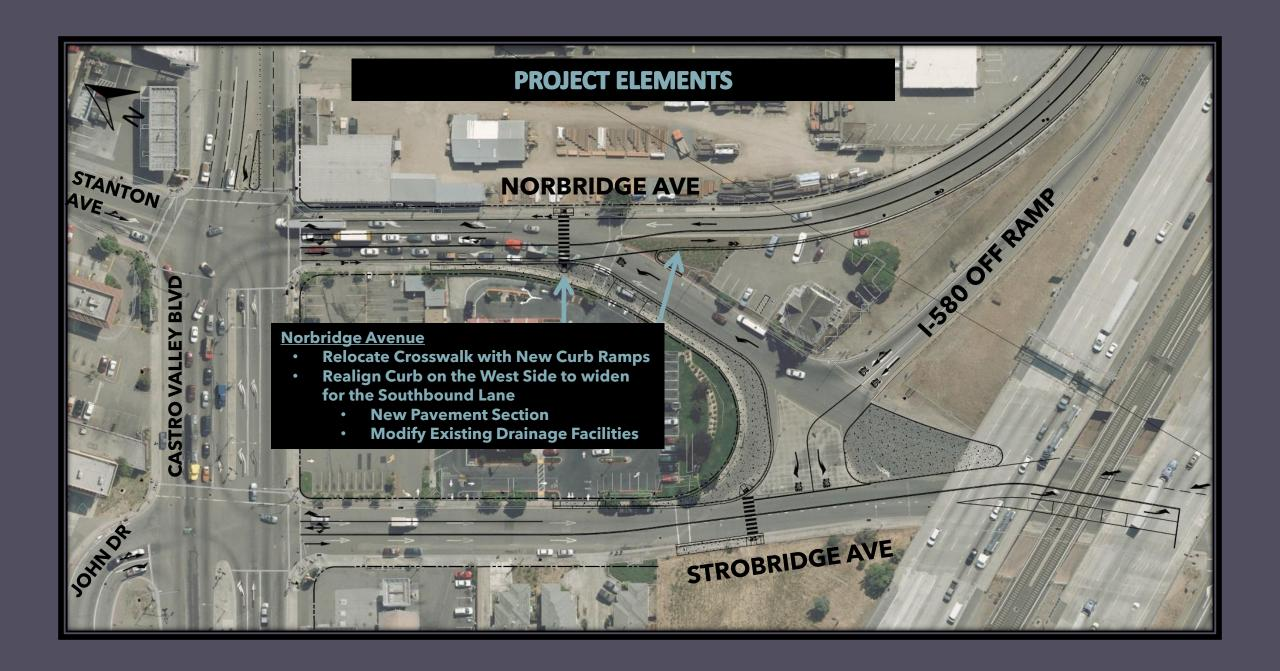
#### Project Objectives

 Improve traffic circulation in the area bounded by Castro Valley Boulevard, Strobridge Avenue and Norbridge Avenue

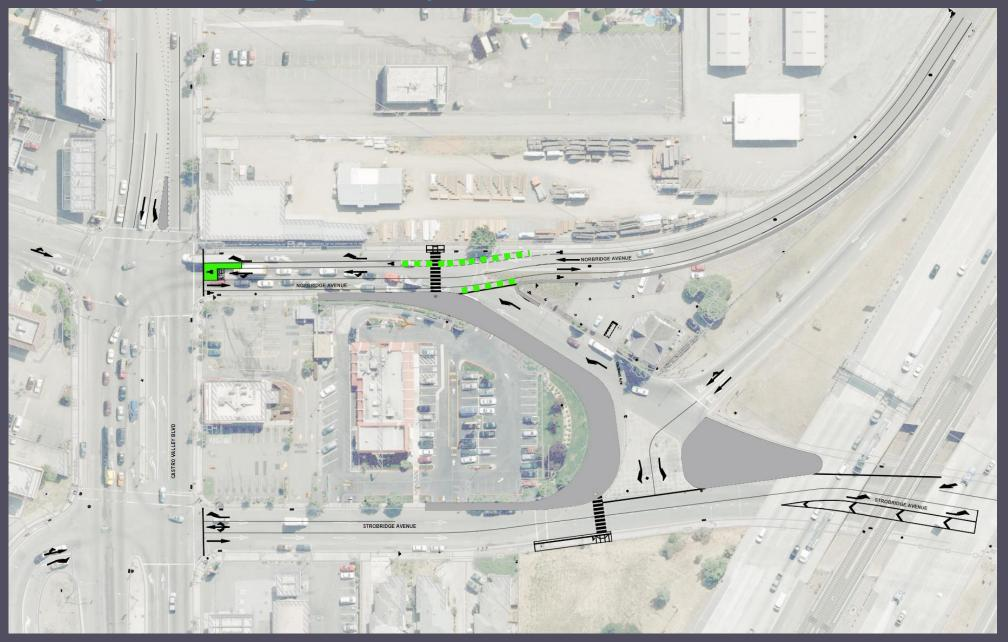
 Create a connection that enables alternative east-west connection to Castro Valley Boulevard



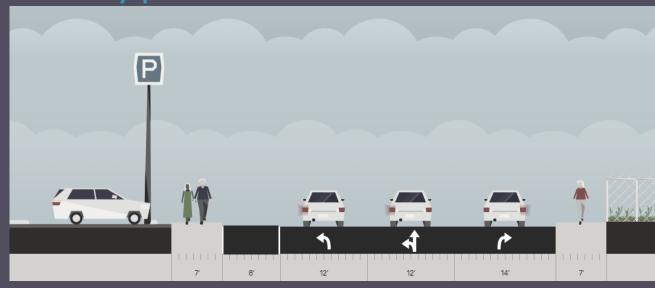




## Project Design Layout



#### Typical Section at Castro Valley Boulevard



DEFOUR 580 EAST →

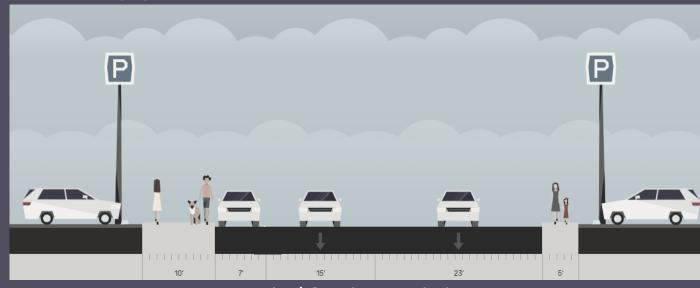
**Typical Section - Existing** 

Street View - Existing

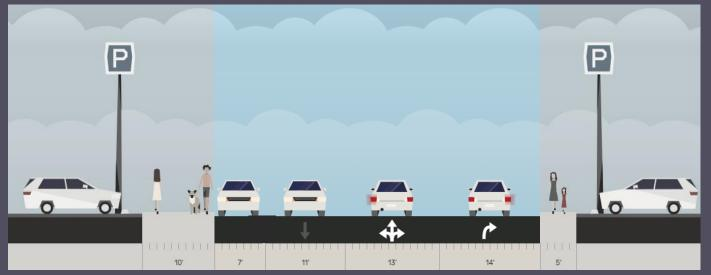


Typical Section - Proposed

### Typical Section on Strobridge Avenue



Typical Section - Existing



**Typical Section - Proposed** 



Street View - Existing

#### Bicycle Network Alameda County Unincorporated Areas - West **Proposed Bikeways** --- Class I - Multi-Use Path --- Class II - Bike Lane, Buffered Bike Lane, Climbing Lane --- Class III - Bike Boulevard or Rural Route --- Class IV - Separated Bike Lane **Existing Bikeways** Class I - Multi-Use Path Class II - Bike Lane Class III - Wide Curb Lane/Shoulder Transit ACE Amtrak BART Other Parks Water M Schools

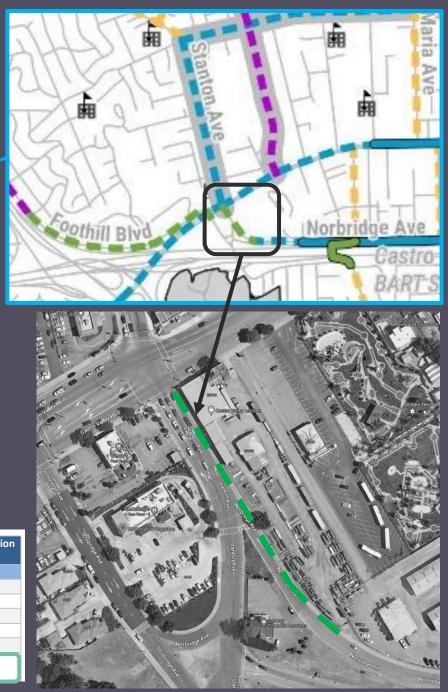
Disclaimer: Proposed projects that may affect on-street parking are subject to further study and community review. In the interim, these streets may be implemented as Class III facilities.

May Affect Parking

Figure 4.7. Bicycle Network - West

Project ID	Roadway	From	То	Recommendation	Recommended Actions	Prioritization Tier
Castro Valley (continued)						
95	E. Castro Valley Blvd	Chaparral Ln	Five Canyons Rd	Class II - Bike Lane	further study	Medium
95	E. Castro Valley Blvd	Center St	Crow Canyon Rd	Class II - Bike Lane	further study	Medium
41	Lake Chabot Rd	Somerset Ave	Seven Hills Rd	Class IV - Separated Bike Lane	further study	Medium
41	Lake Chabot Rd	Castro Valley Blvd*	Somerset Ave	Class IV - Separated Bike Lane	further study	Medium
92	Norbridge Ave	Tyee Ct	Stanton Ave	Class II - Bike Lane	widen road	Medium
					widen sidewalk,	
92	Norbridge Ave (North side)	Castro Valley Blvd*	Stanton Ave	Class I - Shared Use Path	mark/sign as Class I	Medium

TOOLE



## Schedule



Traffic Study – Completed in August 2021



Preliminary Engineering – Completed in August 2022



Environmental Clearance – Completed in January 2023



Final Design, Expected Completion – June 2023



Secure Caltrans Encroachment Permit – July 2023



Construction to begin – Fall 2023

# QUESTIONS



